

LAND USE BYLAW NO. 81/07

2008

SUMMER VILLAGE OF ISLAND LAKE SOUTH LAND USE BYLAW

BYLAW NO. 81-07

TABLE OF CONTENTS

SECTION 1 – DEFINITIONS AND INTERPRETATION	3
1.1 Title	3
1.2 Repeal and Replacement	3
1.3 Items Included	3
1.4 Headings	3
1.5 The Land Use Districts Map	3
1.6 Definitions, General:	4
1.7 Land Use Definitions	7
SECTION 2 – ADMINISTRATION	8
2.1 Development Authority	8
2.2 Duties of Development Authority	8
2.3 Duties With Respect to Development Permit Applications	9
2.4 Variance Powers	10
2.5 Development Permits	11
2.6 Development Permit Applications	13
2.7 Development Permit Fees	14
2.8 Appeals	15
SECTION 3 – DEVELOPMENT CONTROL REGULATIONS, GENERAL	15
3.1 Site Grading	15
3.2 Relocation of Buildings	16
3.3 Engineering Requirements and Other Referrals	16
3.4 Appearance of Site	16
3.5 Sewage Disposal	17
3.6 Potable Water Supply	17
3.7 Mobile Homes	17

3.8 Re	creational Vehicles	17
SECTION 4	- LAND USE DISTRICTS	18
4.1 R1	RESIDENTIAL DISTRICT	18
	(a) General Purpose	18
	(b) Permitted Uses	18
	(c) Discretionary Uses	18
	(d) Development Control Regulations	18
4.2 R	RESERVE	20
	(a) General Purpose	20
	(b) Permitted Uses	20
	(c) Discretionary Uses	20
	(d) Development Control Regulations	20
SECTION 5	- FORMS	24
	(a) Application for Development Permit	25
	(b) Notice of Decision of development permit	26
	(c) Notice of decision of development officer	27
	(d) Notice of appeal hearing	28
	(e) Notice of appeal decision	29

SUMMER VILLAGE OF ISLAND LAKE SOUTH LAND USE BYLAW BYLAW NO. 81-07

SECTION 1 – DEFINITIONS AND INTERPRETATION

1.1 Title:

This Bylaw is the **SUMMER VILLAGE OF ISLAND LAKE SOUTH LAND USE BYLAW** and will be referred to as such.

1.2 Repeal and Replacement:

- (a) Bylaw No. 56-97 (the "Previous Land Use Bylaw"), is hereby repealed in its entirety and replaced with this Bylaw. The provisions of this Bylaw come into effect upon enactment, and, thereafter, no application for a Development Permit shall be evaluated under the Previous Land Use Bylaw whether the application respecting same was received before the enactment of this By-Law or not.
- (b) Any other Bylaws of the Summer Village relative to the establishment and operation of a Development Appeal Board or a Subdivision and Development Appeal Board (the "Previous Appeal Bylaws") are hereby repealed in their entirety and replaced with this Bylaw. The provisions of this Bylaw come into effect upon enactment, and, thereafter, no Development Appeal shall be pursued under the Previous Appeal Bylaws whether the Development Appeal was filed before the enactment of this Bylaw or not.

1.3 Items Included:

This Bylaw includes the text contained herein and the Land Use Districts Map appended hereto as "figure 3" on page 23.

1.4 Headings:

Headings and titles appearing in this Bylaw shall be deemed to form a part of the text of this Bylaw.

1.5 The Land Use Districts Map:

The Land Use Districts Map appended hereto as Figure 3 divides the geographic area of the Summer Village into distinct Land Use Districts. In the event of any dispute arising as to the geographical extent of any Land Use District or as to the precise location of the boundary of any Land Use District, the following rules shall apply:

- (a) where a Land Use District boundary is shown as approximately following the centre of any roadway, it shall be deemed to follow the centre line thereof;
- (b) where a Land Use District boundary is shown as approximately following the boundary of a Site, the Site boundary shall be deemed to be the boundary of the Land Use District for that portion of the Land Use District boundary, which approximates the Site boundary;
- (c) where a Land Use District boundary is shown as approximately following the corporate limits of the Summer Village, it shall be deemed to be following corporate limits of the Summer Village; and
- (d) where a Land Use District boundary is shown as approximately following the shore line of Island Lake, it shall be deemed to follow such shore line, and, in the event of any movement in such shore line, it shall be deemed to move with the same.

1.6 Definitions, General:

Words and phrases appearing in this Bylaw which are otherwise defined in the Act shall bear the meaning prescribed by the Act. Subject thereto, the following words shall bear the following meanings, unless the context requires otherwise, namely:

- (a) "Accessory Building" mean a building or structure located on the same Site as a Principal Building, which building is subordinate to and is of a type normally incidental to the Principal Building and the use of which building is subordinate to and is normally incidental to the use of the Principal Building;
- (b) "Accessory Use" means a use of land or a building which is subordinate to and is normally incidental to any use of land or use of the Principal Building lawfully occurring on a Site;
- (c) "Act" means the *Municipal Government Act*, RSA 2000, Chapter M-26 and all amendments thereto and substitutions therefore;
- (d) "Appeal" means a Development Appeal or a Subdivision Appeal, as the case may be, and:
 - (i) "Development Appeal" means an appeal taken pursuant to section 685 of the Act; and
 - (ii) "Subdivision Appeal" means an appeal taken pursuant to section 678 of the Act;

- (e) "Board" means the Subdivision and Development Appeal Board established at Section 2.8 of this Bylaw;
- (f) "Boathouse" means an Accessory Building, the purpose of which is the storage of boats and related equipment;
- (g) "Building Height" means the vertical distance between the horizontal plane through Grade and a horizontal plane through:
 - (i) the highest point of the roof in the case of a building with a flat roof or a roof having a slope of less than 20 degrees; and
 - (ii) the average level between eaves and ridges in the case of a pitched, gambrel, mansard or hipped roof or a roof having a slope of more than 20 degrees; provided that, in all such cases, the ridge line of the roof shall not extend more than 1.5 meters above the maximum permitted Building Height of the Land Use District;
- (h) "Carport" means an Accessory Building (which may or may not be attached to the Principal Building) used for parking not more than two private motor vehicles and which has not less than 40 percent of its total perimeter open and unobstructed;
- (I) "Council" means the municipal council of the Summer Village;
- (j) "Development" means development as defined in the Act;
- (k) "Discretionary Use" means a use of land or buildings in a Land Use District in respect of which a Development Permit may be issued at the discretion of the Development Authority, with or without conditions;
- (I) "Dwelling Unit" means a self-contained living premises consisting of one or more rooms with cooking, eating, living, sleeping and sanitary facilities for domestic use, but does not include a Mobile Home, a recreational Vehicle nor a Guest Cottage;
- (m) "Garage" means an Accessory Building (which may or may not be attached to the Principal Building but which does not share footings with the Principal Building) used for parking not more than three private motor vehicles;
- (n) "Grade" means the elevation of a Site employed for purposes of determining Building Height. In determining Grade, the Development Authority shall select from the following methodologies that one which best ensures compatibility with neighboring developments, namely:

- (i) if the applicant can show by reference to reliable surveys that the pre-Development elevation of the Site varies by no more than one meter in 30 lineal meters, the Development Authority may determine Grade by calculating the average of the highest and lowest elevation on the Site; or
- (ii) the Development Authority may determine Grade by calculating the average of the pre-Development elevations at the corners of the Site as shown on a reliable survey; or
- (iii) the Development Authority may determine Grade by calculating the average elevation of the corners of the buildings on all properties abutting the Site;
- "Lot" means one or more parcels of land in respect of which a single Certificate of Title has been issued;
- (p) "Mobile Home" means a year-round, portable residential structure, less than 16 ft. wide that is constructed in one or more parts on a permanent undercarriage or chassis and is specifically designed with the intent of being easily transported from time to time from one location to another and is designed to be occupied without being placed on a permanent foundation;
- (q) "Permitted Use" means a use of land or buildings in a Land Use District in respect of which a Development Permit must be issued by the Development Authority, with or without conditions, provided that the same is otherwise in strict compliance with and conformity to the provisions of this Bylaw and the Act;
- (r) "Principal Building" means a building which:
 - (i) is the chief or main building amongst all buildings on a Site and;
 - (ii) exemplifies, by reason of its character and intended function, the primary use of the Site upon which it is located;
- (s) "Recreational Vehicle" means a mobile unit which is designed to be used as temporary living or sleeping accommodation, and includes, but is not limited to, holiday trailers, tent trailers, truck campers, vans, and motor homes, but does not include a Mobile Home;
- (t) "Site" means one or more contiguous Lots in respect of which an application for a Development Permit is being made;
- (u) "Site Coverage" means the total horizontal area of all buildings or structures on a Site which are located at or higher than 1.0 metre above Grade calculated by perpendicular projection onto a horizontal

plane from one point located at an infinite distance above all buildings and structures on the Site. This calculation shall not include:

- (i) steps, eaves, cornices, and similar, minor projections;
- (ii) driveways, aisles and parking areas or pads unless they comprise part of a structure which extends 1.0 metres or more above Grade; or
- (iii) unenclosed inner and outer courts, terraces and patios where these are less than 1.0 metre above Grade.
- (v) "Storey" means each portion of a building situated between the top of any floor and the top of the floor next above it. If there is no floor above, the Storey is the portion of the building situated between the top of any floor and the ceiling above it. If the top of the floor directly above a basement is more than 1.83 metres above Grade, such basement shall be considered a Storey for the purpose of this Bylaw;
- (w) "Storey, Half" means a Storey under a gable, hip, or gambrel roof, the wall plates of which, on at least two opposite walls, are not more than 0.66 meters above the floor of such Storey;
- (x) "Summer Village" means the Summer Village of ISLAND LAKE SOUTH;
- (y) "Yard" means a part of a lot upon or over which no principal building is to be erected and includes front, rear and side yards (see Figure 1). In the case of lakeshore lots, the front yard is the yard between the dwelling and the lakeshore property line.

1.7 Land Use Definitions:

The following definitions apply to the uses of land and buildings referred to in this Bylaw, namely:

- (a) "Single Detached Housing" means Development consisting of a single Principal Building containing only one Dwelling Unit and associated Accessory Buildings;
- (b) "Reserve" means Development consisting of land left in its natural state for the purpose of preserving the same for the benefit of native flora and fauna;

- (c) "Office in the Home" means Development consisting of the use of a minor portion of an approved Single Detached Housing Development by a resident of the Principal Building as an office for a business which business meets the following criteria, namely:
 - (i) the business use is secondary to the residential use of the building in which it is located;
 - (ii) the business and its operations are undetectable from the exterior of the property; and
 - (iii) except for residents of the Principal Building, no employees of the business use any portion of the Site or any improvement thereon as a workplace;
- (d) "Overflow Parking Facilities" means Development designed to provide parking for public or private events.

SECTION 2 – ADMINISTRATION

2.1 Development Authority:

The Development Authority for the Summer Village shall be that designated officer, municipal planning commission or other person or organization designated as such by the Council, by bylaw, from time to time. In addition, the Development Authority shall be the designated officer of the Summer Village contemplated at Section 542 of the Act.

2.2 Duties of Development Authority:

The Development Authority shall:

- receive, consider and decide upon all Development Permit applications in accordance with the provisions of this Bylaw and the Act;
- (b) make available for inspection by members of the public a copy of this Bylaw and ensure that copies of this Bylaw are available for purchase at a reasonable price;
- (c) make available for inspection by members of the public copies of all Development Permit applications made and all Development Permits issued hereunder; and
- (d) exercise development powers and perform duties on behalf of the Summer Village in accordance with the Act and this Bylaw.

2.3 Duties With Respect to Development Permit Applications:

The Development Authority:

- (a) shall review each Development Permit application submitted to the Summer Village and confirm that the same is complete in accordance with the requirements of this Bylaw;
- (b) shall approve, without conditions or with such conditions as required to ensure compliance with this Bylaw, a Development Permit application for the development of a Permitted Use, provided that such Development complies with all of the provisions of this Bylaw;
- (c) shall refuse a Development Permit application for the development of a Permitted Use or a Discretionary Use if the Development does not otherwise comply with this Bylaw unless a variance is granted in accordance with Section 2.4 of this Bylaw, in which latter case the proposed Development shall be deemed to constitute a Discretionary Use in any event;
- (d) may refuse or approve, with or without conditions, a Development Permit application for the Development of a Discretionary Use;
- (e) shall refuse a Development Permit application for the Development of a use which is neither a Permitted Use nor a Discretionary Use in the applicable Land Use District;
- (f) shall, where any Development Permit application is refused, provide notice of such refusal in writing to the applicant together with the Development Authority's reasons for such refusal;
- (g) shall, where any Development Permit application is approved and the remaining requirements and provisions of this Bylaw have been complied with and met:
 - (i) attach to the Development Permit as a part of the Development Permit written reasons for the granting of any variance given in accordance with Section 2.4;
 - (ii) issue the Development Permit to the applicant;
 - (iii) provide by regular mail to all assessed owners of property (whether such property lies inside or outside the corporate limits of the Summer Village) within 60 meters of the boundaries of the Site a copy of the Development Permit; and
 - (iv) cause to be posted at a conspicuous location on the site a copy of the Development Permit which posting shall remain

until either the expiry of the Development Permit or the completion of the Development described therein; and

- (h) may require as a condition of issuing a Development Permit that the applicant enter into an agreement with the Summer Village to do all or any of the following:
 - (i) to construct or pay for the construction of a road required to give access to the Development;
 - (ii) to construct or pay for the construction of a pedestrian walkway system to serve the Development or pedestrian walkways to connect the pedestrian walkway system serving the Development with a pedestrian walkway system that serves or is proposed to serve an adjacent Development or both;
 - (iii) to install or pay for the installation of public utilities that are necessary to serve the Development;
 - (iv) to construct or pay for the construction of off-street or other parking facilities;
 - (v) to pay any off-site levy or redevelopment levy imposed by Bylaw;
 - (vi) to give security to ensure that the terms of any agreement entered into pursuant to this Section are carried out.

2.4 Variance Powers:

- (a) Subject to the provisions of Section 2.4(c), the Development Authority may, with respect to any Development Permit application, vary the requirements of the Development Control Regulations of this Bylaw where the proposed Development would not, in the Development Authority's opinion:
 - (i) unduly interfere with the amenities of the neighborhood; nor
 - (ii) materially interfere with or affect the use, enjoyment or value of neighboring properties, and the proposed Development would conform with the use prescribed for the subject land or building in this Bylaw.
- (b) Where an applicant requests or requires the Development Authority to exercise its variance powers pursuant to this Section, the Summer Village shall, at the sole cost and expense of the applicant:

- (i) post for no less than seven (7) consecutive days a notice at a conspicuous location on the Site, clearly visible from the adjacent roadway, advising the public of the variance or variances requested or required; or
- (ii) provide all assessed owners of property (whether such property lies inside or outside the corporate limits of the Summer Village) within 60 metres of the boundaries of the Site with detailed, written notice of the variance or variances requested or required, and the Development Authority shall not exercise its variance powers unless and until these preconditions are completed to the satisfaction of the Development Authority. The foregoing notwithstanding, the Development Authority may, at any time prior to exercising the same, consult with property owners who may be affected by a proposed exercise of the Development Authority's variance powers.
- (c) The provisions of Section 2.4(a) notwithstanding, the Development Authority is not authorized to vary any Development Control Regulation which addresses:
 - (i) Building Height; nor
 - (ii) the number of Dwelling Units that may exist on a Site.

2.5 Development Permits:

- (a) Except as provided herein, no person shall commence, or cause or allow to be commenced nor carry on, or cause or allowed to be carried on a Development without a Development Permit therefore issued under the provisions of this Bylaw.
- (b) A Development Permit issued under the provisions of this Bylaw shall not be required for any of the following:
 - (i) maintenance of or repairs to a building if the work to be undertaken does not include any structural alterations and does not result in the addition of a Dwelling Unit;
 - (ii) the erection of a portable single storey Accessory Building comprising no greater than 10.0 square metres in Site Coverage; provided that the area of the same shall be considered in calculating aggregate Site Coverage for the Site;

- (iii) the erection of a temporary structure, the sole purpose of which is incidental to the carrying out of a Development for which a Development Permit has been issued hereunder, provided that the same is removed promptly upon completion of the said Development;
- (iv) landscaping where the existing grade of and the existing surface drainage pattern of and from the Site is not materially altered;
- (v) the demolition of a building or structure where a Development Permit has been issued hereunder for a new Development on the same Site and the demolition of an existing building or structure is implicit in that Development Permit;
- (vi) the erection on a Site of a temporary sign of modest proportions advising that the Site is for sale or for rent, provided the sign is removed promptly upon the sale or rental of the Site, as the case may be;
- (vii) the erection on a Site of a temporary sign in connection with an election for public office, provided the sign is removed promptly upon the completion of the election;
- (viii) the erection of a fence or gate no higher than 0.9 metres in any Front Yard or 1.5 metres in any Side Yard or in any Rear Yard:
- (ix) the installation, repair or maintenance of a public utility (as defined in the Act) within or upon a road or a public utility lot;
- (x) activities otherwise exempted by the Act from the requirement for a Development Permit; and
- (xi) work being pursued under the authority of a Development Permit issued pursuant to the Previous Land Use Bylaw.
- (c) When an application for a Development Permit has been approved by the Development Authority, such Development Permit shall not be valid unless and until all conditions of the approval (except those of a continuing nature) have been fulfilled and until the statutory period for the filing of an appeal against the issuance of such Development Permit has expired.
- (d) When a Development Appeal is filed against the issuance of a Development Permit or against the imposition of any condition on a Development Permit, the Development Permit shall be suspended and deemed invalid pending the withdrawal of the appeal or the final decision of the Board, as the case may be. Where a subsequent

appeal is taken to the Court of Appeal, the Development Permit shall be further suspended and deemed invalid pending the final decision of the Court of Appeal and the completion of any process directed by the Court of Appeal.

- (e) A Development Permit shall expire and shall no longer be valid after one year from the date of its issuance if no substantial construction pursuant thereto has been initiated. For purposes of this Subsection, construction includes, but is not limited to, site preparation or excavation.
- (f) All construction relative to a Development Permit shall be completed within one year next following the issuance of that Development Permit or within one year next following the final decision of the Board in relation thereto, as the case may be. The Development Authority may, on application made prior to the expiry of such one year period and at its discretion, extend the said period for one further year.
- (g) If a Development Permit is issued for a Site in respect of which any other Development Permit has been previously issued, all previous Development Permits shall be invalid to the extent the physical aspects of the newly approved Development conflict with the same or to the extent the newly approved Development could not occur simultaneously upon the Site in conformity with the provisions of this Bylaw.

2.6 Development Permit Applications:

Every application for Development Permit shall:

- (a) be initiated by the submission to the Summer Village of a standard form application document adopted from time to time by resolution of Council;
- (b) be signed by the registered owner of the Site or by the authorized agent of the registered owner;
- (c) contain sufficient details as to the proposed use and occupancy of the Site and of all buildings located or proposed to be located thereon to enable the Development Authority to determine compliance with this Bylaw;
- (d) include site plans to scale and a survey in a form and to a standard that is satisfactory to the Development Authority demonstrating:
 - (i) the location and dimensions of all required Yards;

- (ii) the location and horizontal dimensions of all buildings and other improvements located and proposed to be located on the Site;
- (iii) the location and horizontal dimensions of all roof overhangs, balconies and other projections from buildings located and proposed to be located on the Site;
- (iv) calculations of Site Coverage;
- (v) the locations of all municipal services to and within the Site;
- (vi) details as to the landscaping proposed for the Site; and
- (vii) parking areas, driveways and the location of all proposed accesses on to public roads;
- (e) include elevations and other drawings as the development Authority may require, all to a scale, in a form and to a standard satisfactory to the Development Authority demonstrating:
 - (i) the height and other dimensions of all buildings and other improvements located and proposed to be located on the Site;
 - (ii) the location of all exterior windows, doors and other openings in the buildings and other improvements located and proposed to be located on the Site; and
 - (iii) the exterior finishes and treatments to be incorporated in the Development; and
- (f) include any other drawings, plans, information, tests or surveyors' reports regarding the Site, the proposed Development or the potential impact of the proposed Development on neighboring properties as may be directed by this Bylaw or as the Development Authority may, in its discretion, direct.

2.7 Development Permit Fees:

The Council may, by resolution, impose a fee or a schedule of fees for the making of any Development Permit application, and no application for Development Permit will be considered complete until such fee has been paid to the Summer Village.

2.8 Appeals:

- (a) The Subdivision and Development Appeal Board is hereby established to deal with Appeals in accordance with the Act. The members of the Board shall be three members of which the majority cannot be council, and shall, subject to the provisions of the Act, be appointed by Resolution of Council on an *ad hoc* basis as and when any Appeal is received. The Board members' terms of office shall extend to the time when the Board issues a decision in relation to the Appeal which prompted their appointment. A majority of the members of the Board then currently holding office constitutes a quorum of the Board.
- (b) Hearings before the Board shall be open to the public, but following the close of a hearing, the Board shall deliberate and arrive at its decision *in camera*. All Appeals shall be undertaken and conducted in accordance with the Act.
- (c) Prior to the commencement of a hearing, the members of the Board shall elect from amongst their number a Chairperson who shall preside at the hearing. Subject to the provisions of the Act and this bylaw, the Board shall be the master of its own proceedings.
- (d) A decision of the Board is final when it is issued in writing and all decisions of the Board shall be signed by the Chairperson or by another member of the Board on the Chairperson's behalf

SECTION 3 – DEVELOPMENT CONTROL REGULATIONS, GENERAL

3.1 Site Grading:

- (a) Where substantial grading of a Site is undertaken separate and apart from any other development of or on that Site, the grading shall be deemed to be a Development and shall require a Development Permit. Grading will be considered substantial if the same may substantially affect drainage patterns on the Site or may cause any adverse impact on neighbouring properties or roadways.
- (b) In every case, whether Site grading forms a separate a part of an overall Development or constitutes a Development in and of itself, Site grades shall be established:
 - (i) in a manner satisfactory to the Development Authority;
 - (ii) in a manner designed to prevent any adverse impact on

neighbouring properties or roadways; and

(iii) in compliance with any applicable Drainage or Grading Plans adopted by the Summer Village.

3.2 Relocation of Buildings:

The relocation of an existing building to a Site as either a Principal Building or an Accessory Building constitutes a Development of that Site. Where a building is to be relocated to a site, the use to which the building is intended to be put:

- (a) must be listed in this Bylaw as a Permitted Use or a Discretionary Use available for that Site; and
- (b) shall be deemed to be a Discretionary Use for purposes of the relocation of that building.

3.3 Engineering Requirements and Other Referrals:

- (a) In any circumstance where the Development Authority is of the opinion it would be prudent to so do, the Development Authority may direct that the applicant for a Development Permit provide a certificate or other report from an engineer or other professional person in relation to a proposed Development or any aspect of it. In such circumstances, the costs of complying with the Development Authority's direction shall be borne by the applicant, and the applicant's application for a Development Permit shall be deemed incomplete until such time as the direction has been complied with.
- (b) In any circumstance where the Development Authority is of the opinion it would be prudent to so do, the Development Authority may refer an application to Alberta Environmental Protection or to any other governmental authority for their comments prior to issuing a Development Permit and may, thereafter, impose a condition on any Development Permit issued that the applicant comply with such requirements of the referral agency as the Development Authority may deem appropriate in the circumstances.

3.4 Appearance of Site

The design, construction and architectural appearance of any building or structure shall be to the satisfaction of the Development Authority, shall not threaten public health or safety and shall be compatible with the general standard of design and construction in the immediate neighborhood of the Site.

No person shall keep in their yards:

- (a) any unlicensed, dismantled, wrecked or dilapidated vehicle for more than 14 consecutive days;
- (b) any fur bearing animals, fowl or livestock other than domestic pets;
- (c) any bulk fuel or petroleum product storage containers;
- (d) any excavation, storage or piling up of materials required during the construction stage unless all necessary safety measures are undertaken; the owner of such materials or excavations assumes full responsibility to ensure the situation does not prevail any longer than reasonably necessary to complete a particular stage of construction work:
- (e) a commercial vehicle loaded or unloaded of a maximum weight in excess of 4000 kg. (8818 lbs.);
- (f) any object or chattel which, in the opinion of the development officer, is unsightly or tends to adversely affect the safety and/or amenities of the summer village.

3.5 Sewage Disposal:

All buildings, facilities and Developments undertaken on a Site shall comply with all Summer Village By-Laws regarding sewage disposal and shall comply with the safety codes Act for the Province of Alberta.

3.6 Potable Water Supply:

Every application for a Development Permit in respect of a residential use shall contain a detailed proposal as to how the Development is to be provided with a supply of potable water, and no Development for residential use shall be permitted unless the same shall be supplied with potable water.

3.7 Mobile Homes:

Mobile Homes less than 16 feet wide are not permitted.

3.8 Recreational Vehicles:

(a) Except during the period of construction of a Principal Building on that Site, a Recreational Vehicle shall not be utilized as a Principal Building or as a Guest Cottage for the residential use of a Site.

- (b) Provided the same does not, in the opinion of the Development Authority, present an unsightly condition on a Site, and provided the same is stored to the rear of the Principal Building, one, unoccupied Recreation Vehicle may be stored on a Site.
- (c) Where more than one recreational vehicle is to be maintained on a parcel for more than 21 consecutive days it shall require a development permit and shall be located in a manner satisfactory to the Development Officer. Permits shall not be issued for more than one recreational vehicle per developed parcel or two recreational vehicles per vacant parcel.

SECTION 4 - LAND USE DISTRICT

4.1 R1 RESIDENTIAL DISTRICT

(a) General Purpose:

The purpose of this District is to provide for low density, residential land use in a lakeside setting.

(b) Permitted Uses:

(i) Single Detached Housing.

(c) **Discretionary Uses:**

- (i) Office in the Home;
- (ii) Public Utility Services.

(d) **Development Control Regulations:**

- (i) The minimum Site width shall be 18.2 metres (60').
- (ii) The maximum number of Dwelling Units that may be located on a Lot is one. Where a Site is comprised of more than one Lot, the maximum number of Dwelling Units that may be located on that Site is one.
- (iii) The maximum Building Height for a Principal Building shall be 10.7 metres.
- (iv) The maximum Building Height for an Accessory Building shall be 7 metres.

- (v) The maximum site coverage for all buildings shall be 35% of the Site Area. The maximum site coverage for Accessory Buildings shall be limited to 93 square metres, in the aggregate. In the case of any site exceeding 45.72 meters in depth, the Development Authority shall direct that buildings be designed and located on the Site in a manner that will, in the opinion of the Development Authority, avoid excessive massing at any particular location on the Site and distribute the impact of construction more evenly over the developable areas of the Site.
- (vi) Setbacks for principal buildings
 - (A) Lakeshore lots

```
Side yard – minimum 3 ft. (1.5 m)
Rear yard – minimum 20 ft (6.10 m)
Front yard – minimum 10 ft. (3.05 m)
```

(B) Back lots

```
Side yard – minimum 3 ft. (1.5 m)
Rear yard – minimum 10 ft. (3.05 m)
Front yard – minimum 20 ft. (6.10 m)
```

- (vii) The foregoing provisions of this Section notwithstanding:
 - (A) verandas, porches, decks, balconies, unenclosed steps and other architectural features which are of a similar character may project up to 1.0 meters into any required Front Yard or Rear Yard; and
 - (B) eaves, chimneys, sills, shade projections, cantilevered projections with windows (such as bay, oriel or similar windows) and other architectural features which are of a similar character may project up to 0.4 meters into any required Yard.
- (vii) Setbacks for accessory buildings
 - (A) no accessory building shall be located in a front yard
 - (B) In the case of corner lots, no accessory building shall be located in the side yard having street frontage within 20 feet (6.10m) of an intersection of streets, lands or a street and a lane;

- (C) The minimum distance between the doors of a garage and a road or lane shall be 20 ft (6.10m);
- (D) The minimum distance between buildings shall be 7 ft (2.13m);
- (E) The minimum side yard setback shall be 3 feet (0.91m);
- (F) The minimum rear yard setback shall be 10 ft. (3.05m);
- (G) Privies shall be located no closer than 10 ft. (3.05m) to the boundary of a street or lane.

4.2 R RESERVE

(a) General Purpose:

The purpose of this District is to provide for areas where no active Development will occur.

(b) Permitted Uses:

(i) Nature Preserves and parks

(c) **Discretionary Uses:**

None

4.2(d) Development Control Regulations

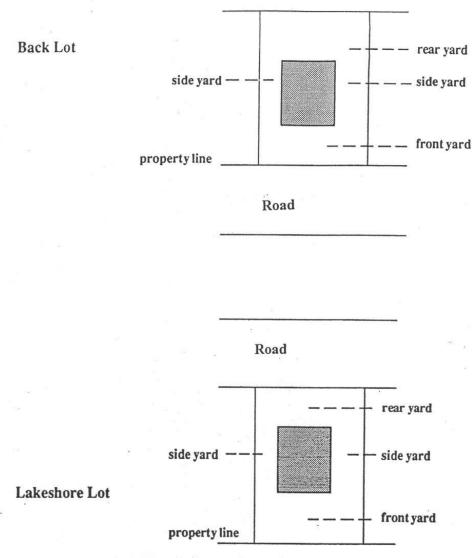
4.2(d)(i) Except for fencing at the perimeter of a Site and except for public utilities (as defined in the Act) passing through a Site, no improvements or structures of any nature or kind may be erected or brought onto the lands.

- 4.2(d)(ii) "The Development Authority may issue a development permit to an adjacent landowner for any improvements or structures existing on a Site owned by the Summer Village at the date this district is applied. A development permit is required for any repair and maintenance of previously approved improvements and structures.. It shall be a condition of every development permit issued pursuant to this section that:
 - (a) The applicant enter into an agreement, satisfactory to the Summer Village, for a license of occupation of the Site owned by the Summer Village, which agreement will be terminable on 30 days notice; and
 - (b) The development permit will be valid for a period of no more than 3 years.

4.2(d)(iii) "This district may be applied to lands owned by the Summer Village and may be applied to other lands within the Summer Village only with the consent of the owner of those lands."

Figure 1

DEFINITION OF YARDS

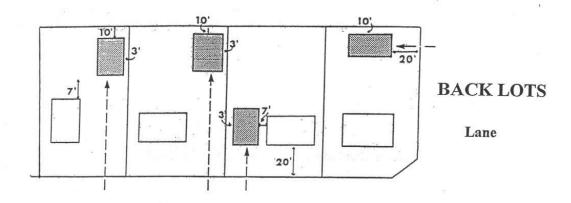


Lakeshore Environmental or Municipal Reserve

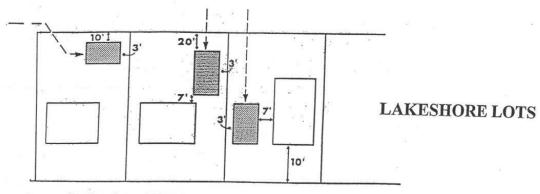


Figure 2

LOCATION OF GARAGES



Street



Lakeshore Environmental or Municipal Reserve

Metric Conversion 3' = .91 m 7' = 2.13 m 10' = 3.05 m 20' = 6.10 m

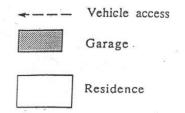
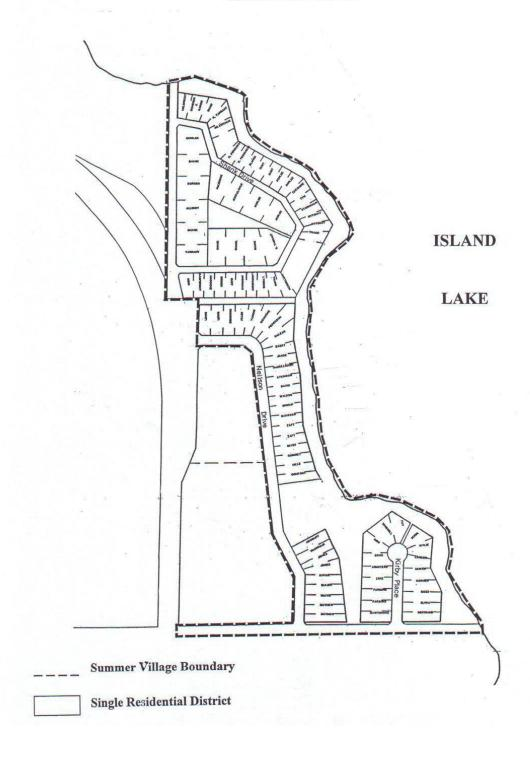


Figure 3

Land Use District Map Island Lake South



SECTION 5

"FORMS"

SUMMER VILLAGE OF ISLAND LAKE SOUTH APPLICATION FOR DEVELOPMENT PERMIT

I/We hereby apply for a Development Permit in accordance with the accompanying plans and supporting information. A site plan shall be submitted with this application. It shall be drawn to clearly show site boundaries, lot dimensions and area; the location of existing and proposed buildings, the use or the intended use of all areas of the site not covered by buildings including decks, fences, driveways, paved areas, easements, utility lines and major landscaping features including trees, shrubs and planted areas; existing and proposed setbacks from property lines; and those portions of the site which shall be left in their natural state.

Note: This is an application for a development permit only. The Summer Village does not issue building permits, however, provincial statutes including, but not restricted to the building code; electrical, plumbing and gas codes; and health and environmental regulations shall also apply.

APPLICANT INFORMATION	
Applicant:	
Address:	Telephone:
Registered owner of land (if different):	
Address:	
LAND INFORMATION	
Address of property to be developed: Registered Plan	
Lot Block Registered Plan	No
Existing use of property:	
DEVELOPMENT INFORMATION	
DEVELOTMENT INFORMATION	
Proposed development (state exactly what it is you pl	lan to do):
Estimated Start date:	Estimated completion date:
Estimated value of project/construction:	
DECLARATION	
	e best of my/our knowledge, factual and correct. I/We hereby give and with respect only to this application.
NOTE: Signature of Registered Landowner, or their let	tter of authorization, is required if different from applicant.
Signature of Applicant	
Signature of Registered Landowner	

FORM "B"

PERMIT	ΓΝΟ	
1 1 1 1 1 1 1 1	1 1 1 1 / 2	

SUMMER VILLAGE OF ISLAND LAKE SOUTH NOTICE OF DECISION ON DEVELOPMENT PERMIT

Applic	ant:			
Addres	ss:			Telephone:
Addre	ss of property to l	oe developed:		
Propos	sed Development:			n No
Lot	Block _	R	Registered Pla	n No
Decision	-	APPROVED APPROVED REFUSED	subject to the sta	andard conditions (below) undard conditions pecial conditions (attached) ontained in the attached letter
т	_			OR ALL DEVELOPMENT PERMITS
<u> </u>				_
(a)				ys after the Date of Issue of Notice of Decision;
(b) (c)	The development or opermit application;	construction shall	be carried out in	conditions contained herein; accordance with the plans contained in the development
(d)	All applicable permit	s shall be obtained	d.	
	<u>IMPORTAN</u>	T NOTICES	REGARDIN	G DEVELOPMENT PERMITS
(a)	the decision to the Su Bylaw. The appeal s	ibdivision and De hall be made in w	velopment Appea riting, and shall b	y the decision of the Development Officer may appeal I Board, in accordance with Part 4 of the Land Use e delivered either in person or by mail to the Summer ue of Notice of Decision.
(b)	appeal has been deter Development Appeal	mined by the Sub Board approve the Subdivision and I	odivision and Dev ne issue of the De Development App	evelopment permit shall not come into effect until the elopment Appeal Board. Should the Subdivision and velopment Permit, the permit shall be considered valid heal Board decision and subject to any Subdivision and
(c)	Subdivision and Dev	elopment Appeal onths from the dat	Board. If the de	date of issue or the date of an approved decision of the velopment authorized by this development permit is no evelopment Officer may declare the permit void, unless
(d)				g permit. The applicant is required to ensure that the applicable municipal, provincial and federal laws.
Date of I	Decision		Issue of f Decision	Signature of Development Officer

<u>THIS IS NOT A BUILDING PERMIT!</u> You will require a building permit. Electrical, gas and plumbing permits may be required as well. These permits can be obtained from <u>The Inspections</u> <u>Group Inc., 12010 – 111 Ave. Edmonton, AB T5G 0E6, Phone 780-454-5048, fax 780-454-5222</u>

FΩ	DM	I "C"	
111			

SUMMER VILLAGE OF ISLAND LAKE SOUTH NOTICE OF DECISION OF THE DEVELOPMENT OFFICER

• •	of a decision of the Develop authorizing the following dev	ment Officer whereby a developmen elopment:
Address of property		
	Registered Plan N	0
may appeal the decision made in writing and shall	to the Subdivision and Develop	y the decision of the Development Office ment Appeal Board. The appeal shall be by mail to the Summer Village office no ision.
Date of Decision	Date of Issue of Notice of Decision	Signature of Development Officer
Mailing Address of the Summer Village:		

FC)RM	"D"
I' (<i> </i>	v

PERMIT	NO.
--------	-----

SUMMER VILLAGE OF ISLAND LAKE SOUTH NOTICE OF APPEAL HEARING

Appeal Board	l against a decis	sion with respect to	de to the Subdivisio Permit No.	-
development (described as foll	lows:		
Applicant:				
Address of pro	operty:			
Lot	Block	Registered Plan	No	
a developmen	t permit for the	following reason(s):	ITH CONDITIONS_	
(continue on r	reverse if necess	ary)		
PLACE OF H	EARING:			
TIME OF HE	ARING:			
DATE OF HE	EARING:			
the hearing and meeting shall s	to be present and ubmit the written	d be heard at the hearin briefs to the Secretary	ye the right to present a g. Persons requiring to of the Subdivision and han	be heard a the Development Appeal
Date of Issue	of Notice		Signature of Secret	
Date of Issue	of monice		\mathbf{c}	ary Development Appeal

Board
Mailing address for the
Subdivision and Development
Appeal Board:

FORM "E"

PERMIT NO.

SUMMER VILLAGE OF ISLAND LAKE SOUTH NOTICE OF APPEAL DECISION

This	is to notify you that	t an appeal against the	•			
			AP	PROVAL		
		-	AP	PROVAL WIT	H CONDITIONS	
		-		FUSAL		
		-				
of a c	development permit	with regard to the fol	llowing	; :		
Annli	iaant.					
Appu	ıcanı:					
Addr	ess of property:					
Lot Block Regi			istered Plan No.			
			_			
was	considered by	the Subdivision	and	Development	Appeal Board	on
Davia	Jammant Amnaal Da	oard with regard to the	Ine	decision of	the Subdivision	and
Deve						
Date of Issue of Notice		Signatur	e of Se			_
		Subdivis	Subdivision and Development Appeal Board			

A decision of the Subdivision and Development Appeal Board is final and binding on all parties and persons subject ONLY to an appeal upon a question of jurisdiction or law pursuant to Section 688 of the Municipal Government Act. An application for leave to appeal shall be made to a judge of the Court of Appeal within 30 days after the issue of the order, decision, permit or approval that is being appealed.